

Address Theme and National Address Database Update

FGDC Steering Committee Meeting
Presented by

Steve Lewis, Department of Transportation

Lynda Liptrap, Census Bureau

Topics

- Address Theme Background and Update
- ❖ NAD Pilot Update
- ❖ NAD Federal User Requirements Workshop



Roles and Responsibilities

Executive Champions

DOT – Steve Lewis

Census Bureau – Tim Trainor

Address Theme Leads

DOT – Steve Lewis

Census Bureau – Lynda Liptrap

Address Theme Subcommittee

DOT – Steve Lewis

Census Bureau – Mark Lange

NAD Dataset Manager

Census Bureau – Matt Zimolzak

NAD Technology Operations Manager

DOT – Steve Lewis

Address Theme and NAD Goals

- **Establish Address Subcommittee**
- Mark Develop Theme Definition
- Establish Theme Community on the GeoPlatform
- ☐ Finalize Subcommittee Charter in progress
- ☐ Assess the DOT Pilot NAD Database
- Develop a Theme Strategic Plan



Address Subcommittee

16 Agency Subcommittee Members

Department/Agency	Department/Agency
Census Bureau	Department of Labor
Consumer Financial Protection Bureau	Department of Transportation
Department of Education	Department of Veterans Affairs
Department of Energy	Federal Emergency Management Agency
Department of Homeland Security	National Technical Information Service
Department of Housing and Urban Development	Office of Management and Budget
Department of the Interior	U.S. Postal Service
Department of Justice	Social Security Administration

Address Subcommittee

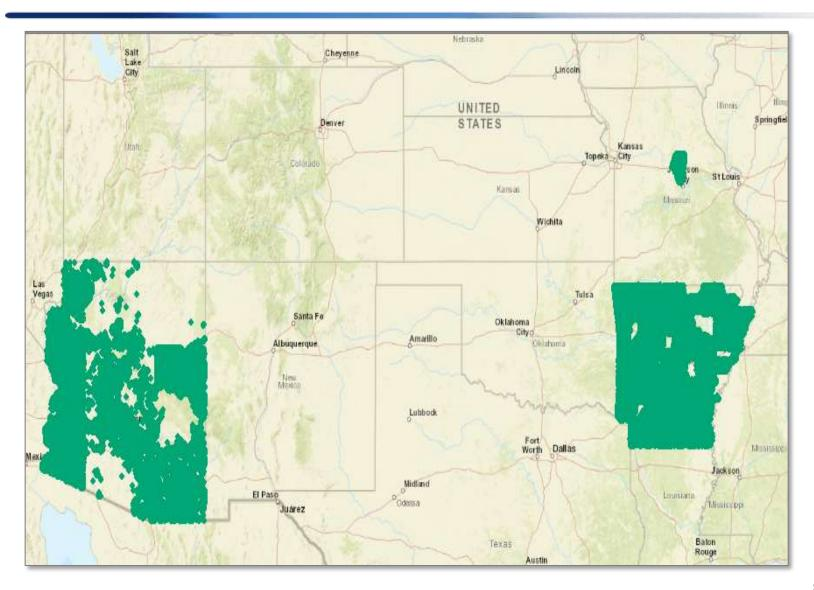
25+ Non-federal Partners

Partner	Partner
State of Arkansas	State of North Carolina
State of California	State of New Hampshire
District of Columbia	National States Geographic Information Council
Commonwealth of Massachusetts	State of Oregon
State of Michigan	Oakland County, Michigan
State of Minnesota	City of Philadelphia
State of Montana	Urban and Regional Information Systems Association
National Association of State 911 Administrators	State of Vermont
State of New Jersey	Washington Metropolitan Area Transit Authority

NAD Update



Pilot Participants Compiled Into NAD Schema

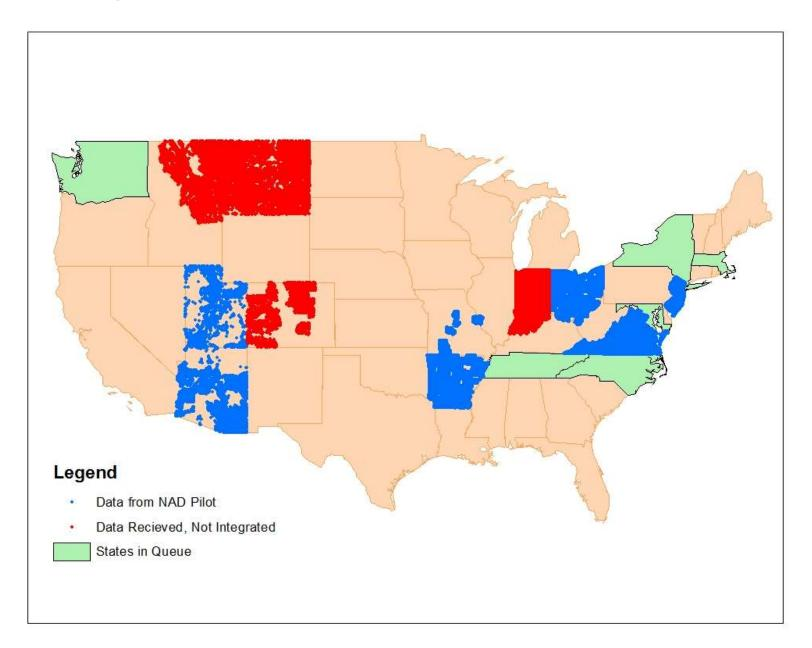


Coalition of the Willing

- Since the release of the minimum content guidelines and schema, 15 additional address programs volunteered to develop their own ETLs
 - District of Columbia
 - New Jersey
 - Ohio
 - Utah
 - Virginia
 - 9 additional counties and 1 city from Missouri (Locals Helping Locals)
- Recently received data from Colorado, Indiana and Montana (not yet loaded into NAD)
- Maryland, Massachusetts, New York, North Carolina, Tennessee, and Washington are in the queue
- Seeking other volunteers through NSGIC



22.3 Million Addresses



What's Next

- Continue the Coalition of the Willing
- Choose platforms for development and production
- Identify funding for continued development
- Make the data available!



NAD Federal User Requirements Workshop



Workshop Process

- Pre-workshop questionnaire
 - Content
 - Metadata
 - Functional
- Presentations
 - Address theme management and NAD background
 - Results from the questionnaire
- Breakout sessions
 - Review questionnaire results
 - Add requirements if necessary
 - Prioritize requirements
- Summary of breakout sessions







Content Requirements

- Key take-away points
 - Federal agencies identified additional requirements
 - NAD Pilot minimum content met the needs of many Federal agencies
- Top five additional content requirements
 - Alternate street names
 - Unit type
 - Postal City/State abbreviation
 - Multi-unit structure flag
 - Geocode confidence and accuracy



Metadata Requirements

- Key take-away
 - Top three needs are essential, remaining are desirable
- Top five metadata requirements
 - Address coordinate reference system
 - Coordinate reference system authority
 - Indicator of quality
 - Unique IDs
 - Address lifecycle



Functional Requirements

- Key take-away points
 - Bulk download serves 90% of agencies needs
 - Functionality beyond tools on Geospatial Platform would be useful
- Top five functional requirements
 - Feedback mechanisms
 - Error correction
 - Functionality development
 - Download tools such as subset download, queuing
 - Anytime access via cloud
 - Batch geocoding service
 - Ability to feed updates to classified systems



Additional Workshop Topics

- Overall workflow
 - Maintenance
- Quality
- Unique IDs
- Linkages to other datasets
 - Infrastructure points (manholes, fire hydrants)
 - Building footprints, parcels, etc.



Next Steps

Produce report of workshop findings with recommendations

Continue discussions on NAD and address topics at monthly Address Subcommittee meetings



NAD Challenges

- Resources needed to host the Pilot NAD
- Currently no funding for NAD development and support
- Need funding strategies for NAD development and support beginning in FY19





Address Theme and NAD Team Contacts

Steve Lewis
steve.lewis@dot.gov
202-366-9223

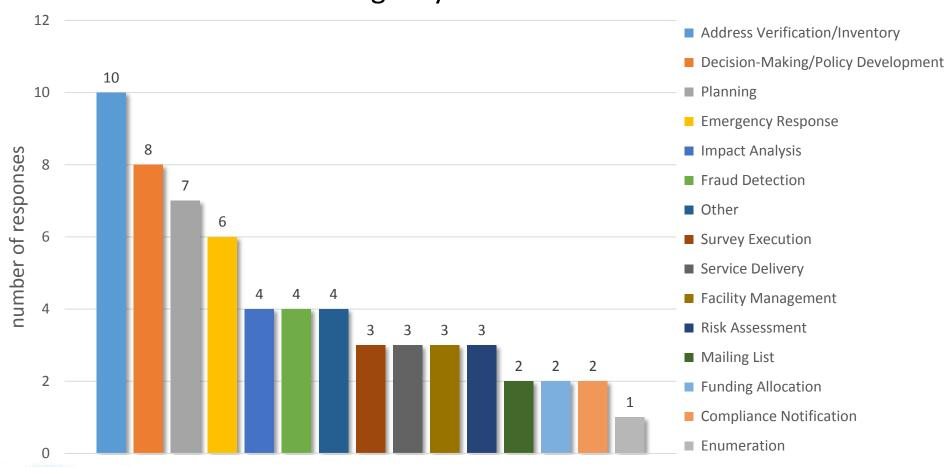
Mark Lange mark.lange@census.gov 301-763-2660

Lynda Liptrap lynda.a.liptrap@census.gov 301-763-1058

Matt Zimolzak matthew.a.zimolzak@census.gov 301-763-9419

Pre-Workshop Questionnaire Preliminary Results

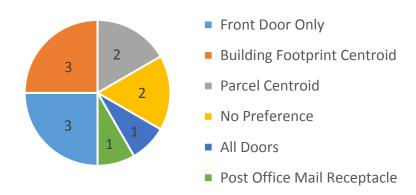




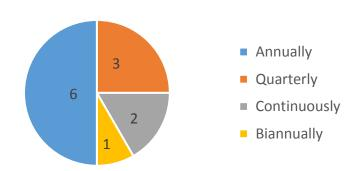


Examples of Pre-Workshop Responses

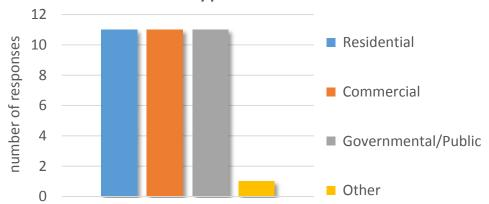
Address Point Location



Update Frequency



Address Type



Data Management Model

