

# **Update on National Address Database Pilot**

FGDC Steering Committee – June 16, 2016



#### Minimum Content Guideline – 3 Components

#### The Address itself

- Address Number
- Street Name
- Subaddress
- City/Town/Place
- County
- State
- Zip

## Geographic Location of the address

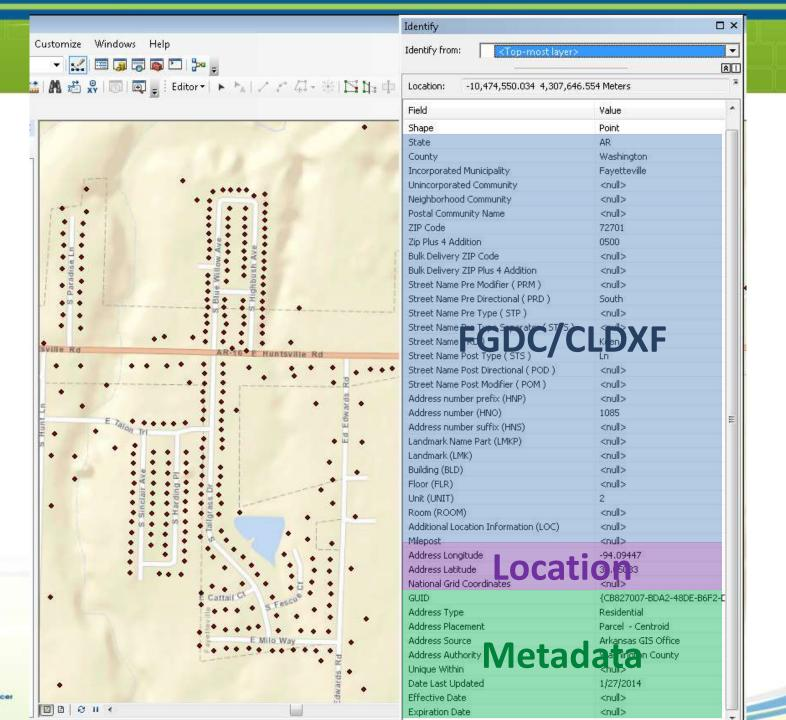
- Lat/Long
- National Grid Coordinates

### Metadata about the address

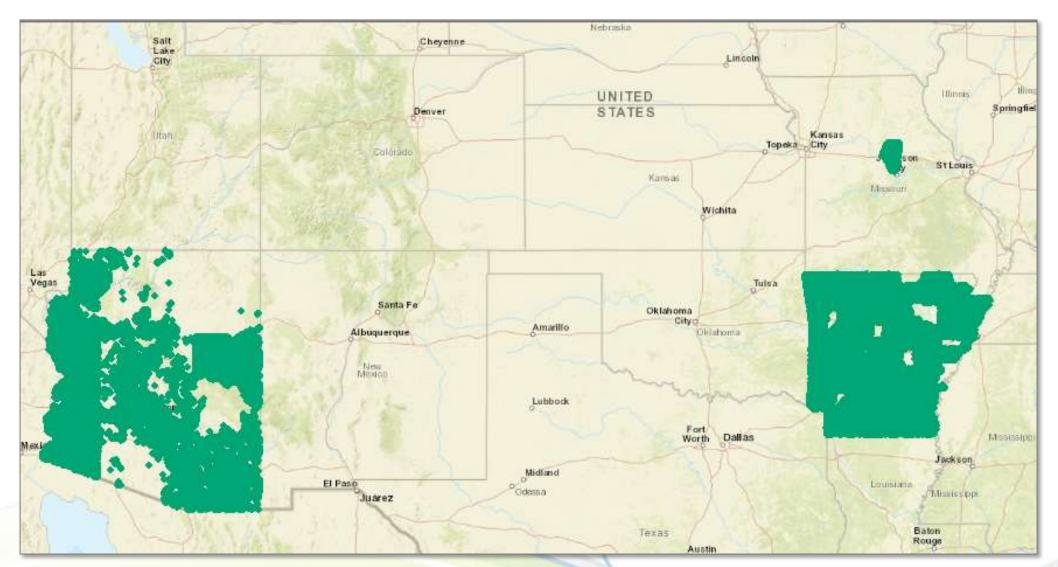
- Address authority
- Address source
- Address date
- Unique ID
- Type (residential, commercial, etc.)
- Placement (rooftop, driveway access, etc.)







### Pilot Participants Compiled Into NAD Schema





### "Have Not" Participant - Jackson County, AR

#### **Data Sources:**

- Countywide E911 Address List
  - 18k records
  - Some missing zip/city info
  - Some basic data scrubbing needed
- Countywide centerlines existed
  - No data scrubbing needed!
- Countywide parcels
  - 79% had some address info
  - Data standardization was needed
    - E.g., for city name, address field, etc.



#### Jackson County, AR Geocoding Approach

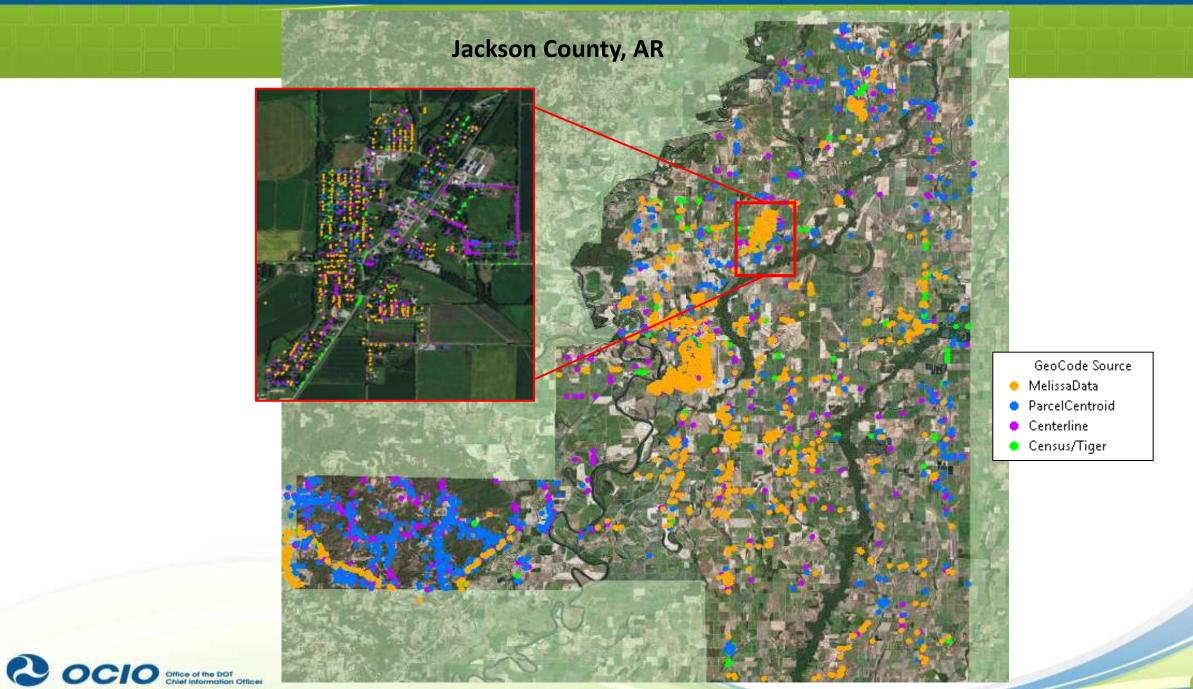
- Multiple geocoding sources were used:
  - Melissa Data (commercial geocoding service)
  - County Parcels
  - County road centerlines
  - Census road centerlines
- If an address wasn't matched in one source, the next source was used.
- Achieved a 77% overall match rate from the 18,469 records



### Final Jackson County Geocoding Results

Source	Total Records Matched	% Matched*
Melissa Data	7,073	38%
Parcel Centroids	1,700	9%
County Centerline	4,112	23%
Census/Tiger Centerlines	1,347	7%
Totals:	14,232	77%





#### What's Next

#### Pilot Phase

- Make available data with AZ, AR & Boone County, MO
- Finalize report Q3 FY16

#### Development

- Choose platform
- Initiate work with states that are prepared to develop ETLs (no cost)
- Identify funding to launch
- Launch Data Challenge for "have nots"



#### Data Challenge

- Goal: develop an app to gather crowd sourced address information
  - Must collect the items identified in the minimum content guideline
- App can be used by
  - Local police and firemen
  - Real estate agents
  - Boy Scouts and Girl Scouts
  - FEMA Corps
  - Public
- Resulting address information would be used as "seed" data for local governments with no data and for QC/QA of existing data



#### **Contact Info**

**Steve Lewis** 

Chief Geospatial Information Officer

U.S. Department of Transportation

(202) 366-9223

steve.lewis@dot.gov

