

Coordination Group Meeting FGDC Business Highlights*

Ken Shaffer
Deputy Executive Director
Federal Geographic Data
Committee

June 7, 2016



Committee's Decisions Summary

- On May 31st, the Executive Committee met and discussed the National Address Database. Key outcomes
 - Creation of a National Address Data Theme
 - The Department of Transportation and the U.S. Census Bureau will be Co Leads of the Address Data Theme
 - DOT and Census will continue with pilot efforts
- Public release of the Performance Dashboard, and the NGDA Lifecycle Maturity Assessment (LMA) Reports
 - On May 19, FGDC announced the public release of the Geospatial Platform Performance Dashboard for the National Geospatial Data Asset (NGDA) Lifecycle Maturity Assessments (LMA) (does require a GeoPlatform account) https://dashboard.geoplatform.gov/



Committee's Decisions Summary

- ❖ A vote to approve the change of the name of the Biota Theme to Biodiversity and Ecosystems Theme was sent to the Steering Committee on May 24th. Votes are due back on June 10th.
- Upon endorsement by the Steering Committee, the official list of National Geospatial Asset (NGDA) Themes, a revision to OMB Circular A-16 Appendix E, will be updated to reflect this change.



Steering Committee

- The next Steering Committee Meeting will be on June 16th at the Department of Transportation. Agenda Topics include:
 - FGDC Current Activities
 - ❖ National Address Database
 - **❖** NGAC Meeting Summary
 - ❖ Geodetic Control Theme Report
 - Geospatial Platform
 - Open Water Data Initiative
 - ❖ 3D Elevation Program
- Registration is required. Email Lucia Foulkes at lfoulkes@usgs.gov) to register.
- ❖ NOTE: Per DOT security, attendees should plan to arrive 30-45 minutes prior the meeting starting time.



NGAC Update

2016 Guidance issued to NGAC in April 2016

- Priority Study Topics:
 - NGDA Evaluation
 - NSDI Strategic Plan Evaluation
 - Emerging Technologies
 - Policy Framework
 - Standards Coordination
 - Landsat Advisory Group
 - Transition Planning



NGAC 2016 Subcommittees

NGDA Evaluation Work Group

- Membership: Bert Granberg (lead), Amber Reynolds, Tony Spicci, Harvey Thorleifson, Jason Warzinik
- ❖ <u>Task</u>: Provide high-level feedback on the FGDC's National Geospatial Data Asset/portfolio management process. Provide input on potential strategic actions based on the results of the NGDA Management Plan evaluation.

NSDI Strategic Plan Work Group

- Membership: : Matt Gentile (lead), Jack Hild, Xavier Irias, Laxmi Ramasubramanian, Molly Vogt
- ❖ <u>Task</u>: Assess the effectiveness and impact of the current NSDI strategic plan. Review and provide feedback on the Vision and Desired Future State described in the strategic plan



NGAC 2016 Subcommittees

Emerging Technologies Subcommittee

- Membership: Doug Richardson (chair), Sarah Battersby (vice-chair), Pat Cummens, Matt Gentile, Jack Hild, Jeff Lovin, Rebecca Moore, Carl Reed, Gary Thompson, Jason Warzinik, May Yuan
- ❖ <u>Task</u>: Provide perspectives and advice on how new technologies will impact the geospatial community or change the way we do business. Describe how these new technologies and changes might be reflected in the NSDI strategic plan framework.

Policy Framework Subcommittee

- Membership: Tony Spicci (chair), Molly Vogt (vice-chair), David Alexander, Bert Granberg, Kevin Pomfret, Laxmi Ramasubramanian, Amber Reynolds, David Wyatt
- ❖ Task: Provide perspectives and advice on how OMB Circular A-16 and the FGDC policy framework might be updated to reflect changes in technology, organizational capabilities, partnerships, and the evolution of the geospatial community.



NGAC 2016 Subcommittees

Standards Coordination Subcommittee

- Membership: Carl Reed (chair), Gen. William Reddel (vice-chair), Talbot Brooks, Xavier Irias, Harvey Thorleifson, Frank Harjo
- ❖ <u>Task</u>: Provide advice on greater adoption and utilization of standards resulting in enhanced interoperability of geospatial data, services, and systems. Provide recommendations on collaboration with voluntary standards organizations to enhance the implementation and uptake of endorsed standards.

Landsat Advisory Group

- Membership: Joanne Gabrynowicz (chair), Frank Avila (vice-chair), Roger Mitchell, Rebecca Moore, (additional non-NGAC members)
- ❖ <u>Task</u>: The specific 2016 Landsat-related issues for consideration by the NGAC will be jointly discussed and refined by the USGS program office and the LAG.



NGAC Points of Contact

- ❖NGAC has designated POCs for several key ongoing geospatial. POCs will coordinate with FGDC and program leads to keep NGAC members updated on key program activities, as needed. POCs are as follows:
 - Geospatial Platform May Yuan
 - Crowdsourced Data Molly Vogt
 - 3D Elevation Program Gary Thompson
 - Geospatial Privacy Kevin Pomfret
 - National Address Data Jason Warzinik
 - NSDI Outreach and Communication Julie Sweetkind-Singer/Keith Masback
 - Tribal Geospatial Activities Frank Harjo
 - Open Water Data Initiative Harvey Thorleifson
 - Geospatial Workforce Talbot Brooks



June 14-15 NGAC Meeting

- U.S. Department of Transportation Building
- Registration required contact Lucia Foulkes (<u>lfoulkes@usgs.gov</u>) by **June 10** to register
- ❖ Agenda Topics:
 - Leadership Dialogue
 - FGDC Report
 - National Parcel Data NGAC Discussion
 - Emerging Technologies Spotlight Session
 - Review of NGDA Work Group paper
 - Review of NSDI Work Group paper
 - 3DEP/Open Water Data Initiative Update
 - NGAC Subcommittee Break-out Sessions
 - NSDI Framework/Transition Plan Dialogue
 - Member Updates
 - Public Comment Period



CG and SC Monthly Membership

❖ No changes this month.



Coordination Group Meeting Dates

❖ 2016 CG Meeting Calendar available on FGDC website

- July 12, 2016 Rachel Carson Room
- August 9, 2016
- September 13, 2016
- October 11, 2016
- November 8, 2016
- December 13, 2016



FGDC Business Update

2014 GAO Engagement

USGS Leadership Change for NGDA Imagery Theme

NGDA Management Plan Activities

FGDC Standards Update

FGDC Website



2014 GAO Engagement – Actions Status

❖2015 GAO report FGDC actions (3 remaining)

- Correct search function on Geospatial Platform and monitor regularly
 - Status: Technical, and catalog record content improvements: on-going
- ❖ Regular collection of Geospatial Platform performance measures with reports to Steering Committee
 - Status: Metrics and dashboards being designed and developed
 - Includes service performance, NDGA Lifecycle assessments, portfolio
- Create address data theme and associated subcommittees and working groups to further a national address database
 - Status: ExCom agree on:
 - Creation of Address Data Theme
 - Co- Leadership role of Address Data Theme by DOT and Census Bureau
 - DOT and Census will continue with pilot efforts
 - Federal government has a leadership role in a NAD
 - Further ExCom Discussion on:
 - NAD governance model



USGS Leadership Change for NGDA Imagery Theme

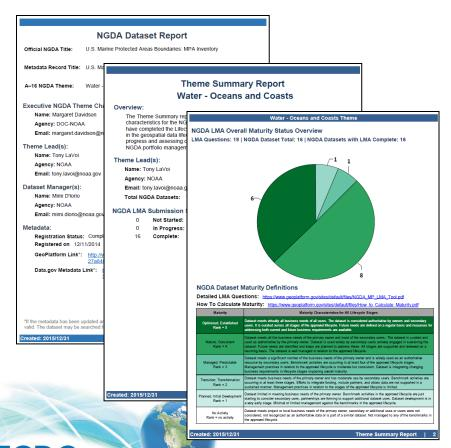
- USGS has shifted the leadership responsibilities to the Land Remote Sensing (LRS) Program
 - From: National Geospatial Program
- LRS discharges authorities assigned to the DOI for leadership in land remote sensing
- Manages functions to enable US access to imagery-base information, including:
 - Operation of the Landsat satellite system
 - Management of National Satellite Land Remote Sensing Data Archive
- Will coordinate its imagery acquisition collection and management activities with the USDA NAIP
- Has already been working with the NDOP
- The Theme Lead POC is being identified



National Geospatial Data Asset (NGDA) Management Plan Performance Dashboard and Reports

Posted on GeoPlatform.gov in May

Performance Dashboard






NGDA Reports: Dataset and Theme Summary

NGDA Lifecycle Maturity Assessment 2015 Report

Analysis and Recommendations

- 1. An overview of the LMA Survey and its components
- 2. A review and summary of all 2015 LMA responses
- 3. A baseline analysis that can be compared to future LMA results
- 4. Supplemental in-depth analyses of select questions
- 5. Recommendations for future LMA improvements
- Share with CG in July/August
- Present to Steering Committee in Fall 2016

NGDA Community comments due June 10






NGDA Web Services and Metadata Project

❖ Providing reliable web services with quality metadata for all NGDA Datasets to improve the GeoPlatform.gov experience by end of 2016

- Updated NGDA Metadata Guidelines
 - CSDGM and ISO
 - Content tags for web services
 - Content tags for geospatial data download
 - Project Open Data JSON in progress
- Instructions to be sent to NGDA Dataset Managers in June





NGDA Management Plan - Current Activities

- Rename Biota Theme to Biodiversity and Ecosystems Theme
 - FGDC Coordination Group endorsed May 20
 - Steering Committee endorsement vote due June 10
- ❖ NGDA MP Evaluation Project
 - NGDA Community Evaluation Survey
 - NGAC Work Group developing white paper
 - Version 1 of Evaluation Report in work
- Theme Strategic Plans
 - Theme Leads coordinating
 - CG members are encouraged to support development
 - Due June 30, 2016



NGDA Management Plan - Current Activities

- Redesign of Theme Lead Collaboration Community (TLCC)
 - Will be re-titled the NGDA Collaboration Community (NCC)
- Theme Administrative Assessment
 - Revise earlier version and will discuss with Theme Leads and Coordination Group
- Theme Lead meeting week of June 20th



NGDA Inventory Updates

Theme Lead Changes

- USGS will be designating a Imagery Theme Co-lead soon
- Geodetic Control Theme Lead
 - Yan Wang (yan.wang@noaa.gov) ended assignment;
 Daniel Roman (dan.roman@noaa.gov) acting Theme Lead

Dataset Manager Changes

NGDA Dataset	New Dataset Manager	Previous Dataset Manager
International Boundary United States Mexico Minute 315 (Governmental Units Theme)	Gilbert Anaya International Boundary and Water Commission Gilbert.Anaya@ibwc.gov	Delbert Humberson IBWC
FS National Forest Dataset (US Forest Service Proclaimed Forests)	Troy Warburton Forest Service (acting) trwarburton@fs.fed.us	Steve Dodds Forest Service (retired)



FGDC Standards Update

May 25, 2016 FGDC Standards WG meeting.

The WG recommended the following standards for FGDC endorsement:

- INCITS/ISO 19115-1:2014[2014] Geographic information Metadata
 - Part 1: Fundamentals
- INCITS/ISO 19157:2013[2014] Geographic information Data quality

Michelle Anthony (USGS) gave an information briefing on the FGDC Service Status Checker, http://registry.fgdc.gov/statuschecker/



INCITS/ISO 19115-1:2014[2014]

 Defines the schema for describing geographic information and services with metadata. It provides information about identification, extent, quality, spatial and temporal aspects, content, spatial reference, portrayal, distribution, and other properties of digital geographic data and services.

Reference:

http://webstore.ansi.org/RecordDetail.aspx?sku=INCITS%2fISO+19 115-1%3a2014%5b2014%5d

 ISO 19115:2003 and CSDGM will be retained as FGDC-endorsed standards for legacy purposes



INCITS/ISO 19157:2013[2014]

- Establishes principles for describing quality of geographic data; defines components; specifies components and content structure of a register for data quality measures; describes general procedures for evaluating data quality; and defines data quality measures for evaluating and reporting data quality.
- Applies to data producers who provide quality information to assess how well a data set conforms to its product specification and data users who determine whether specific geographic data are of sufficient quality for their particular application.
- Does not define minimum acceptable levels of quality for geographic data.



INCITS/ISO 19157:2013[2014]

- Reference:
 - http://webstore.ansi.org/RecordDetail.aspx?sku=INCITS%2fISO+19 157%3a2013%5b2014%5d
- ISO/TS 19138:2006, Geographic data data quality measures will be withdrawn as an FGDC-endorsed standard.



Arctic Spatial Data Pilot

- OGC, USGS, Natural Resources Canada (NRCan), and Arctic Spatial Data Infrastructure participants have issued a Request for Quotation (RFQ) and Call for Participation (CFP) in the OGC Interoperability Program's (IP) Arctic Spatial Data Pilot Phase-2 (Arctic SDP) initiative.
- OGC Arctic SDP will demonstrate distributed online environments for exchange of Arctic geospatial data. Distributed online Web services based on open standards supports processing, visualization, and representation.
- See
 <u>http://www.opengeospatial.org/pressroom/pressreleases/2435</u>

 for more information. Deadline is June 17.



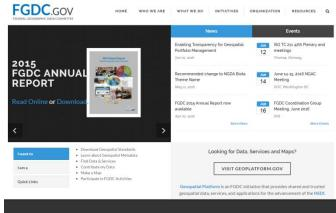
Events

June		
Jun 02	INCITS L1/U.S. TAG	
Jun 07	CG	
Jun 13-17	ISO TC 211 42th Plenary and meetings	
Jun 17	Arctic SDP	End date for RFI and CFP
Jun 20-24	OGC #OGCdublin16	
Jun 22	GWG 16-2 Voting Meeting	
Jun 27-Jul 01	Esri International UC	
July		
Jul 12	CG	
August		
Aug 09	CG	
September		
Sep 13	CG	
Sep 19-23	OGC #OGC tcOrlando2016	
Sep 26-30	INSPIRE Conference 2016	

FGDC Beta Website Feedback Summary

- Availability of Beta release of new FGDC website was announced on May 9 and at the May CG meeting with request for review and feedback
- Received 38 comments from 7 respondents
- Comment categories were 'Missing/Additional content', 'Typos', 'Formatting', 'Layout/Organization'.
- We are addressing all submissions
- Overall the site has been well received and all feedback has been positive

Visit preview.fgdc.gov





New FGDC Website Public Release Timeline

- New website will be released prior to the FGDC Steering Committee meeting on June 16
- Announcement by Ms. Jennifer Gimbel, FGDC Chair



Questions???

