

GeoPathway Initiative Developing the Next Generation of Professionals

Ivan DeLoatch Executive Director, FGDC 9/12/2017

1

GeoPathways Initiative - Purpose



- <u>Purpose/Objective</u>: Developing the Next Generation of Geospatial Professionals
- <u>Alignment</u>
 - NSDI Strategic Framework Strategy III Action 3.3: Build workforce development strategies.

Collaborate with partners to develop skills training for the next generation of spatial analysts, as well as consideration for how we broaden and diversify the spatial workforce.

- Administration goals and objectives
 - Executive Order Expanding Apprenticeships in America
 - M-17-30 <u>FY19 Administration Research and</u> <u>Development Priorities</u> – "Developing a Future Focused Workforce"

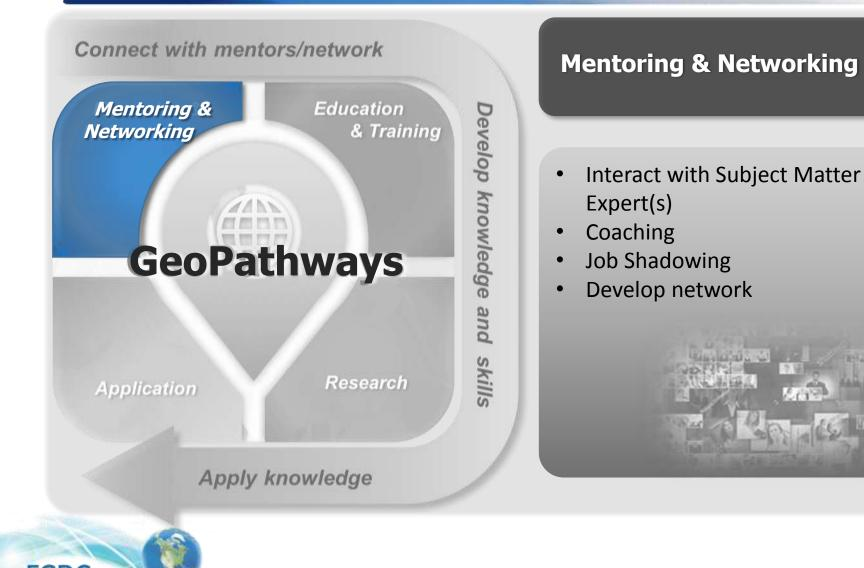


GeoPathways Initiative - Concept & Activities

GeoPathway Workforce development concept



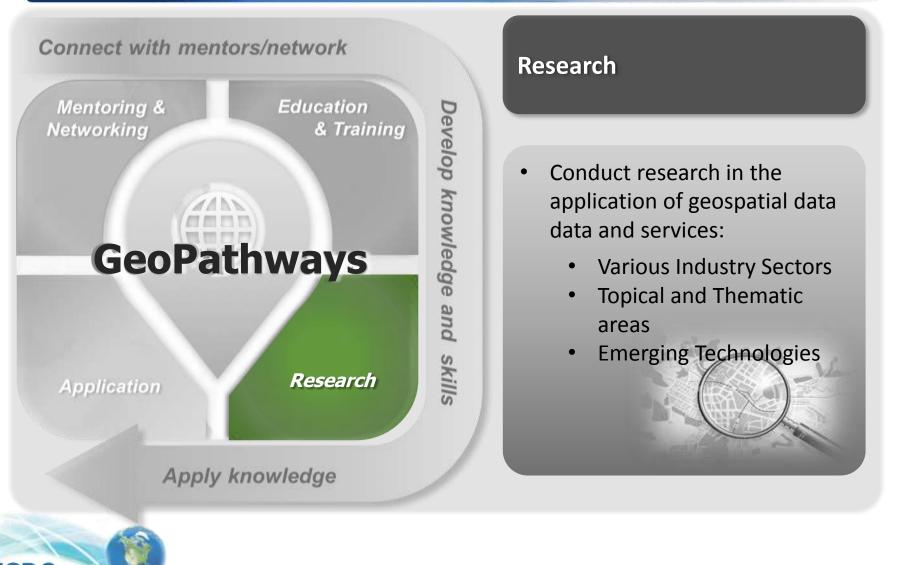
GeoPathways Initiative - Concept & Activities



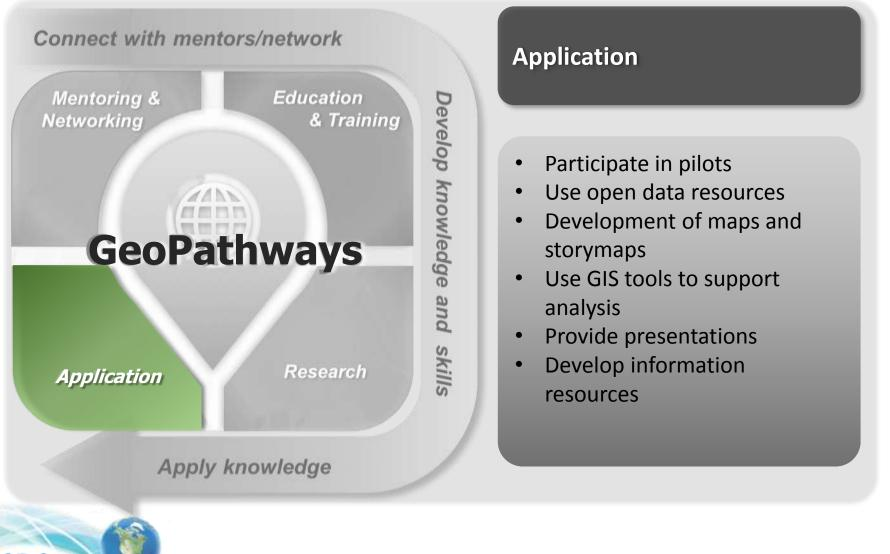
GeoPathways Initiative - Concept & Activities



GeoPathways Initiative – Concept & Activities



GeoPathways Initiative – Concept & Activities



GeoPathways – 2017–2018 Pilot Phase



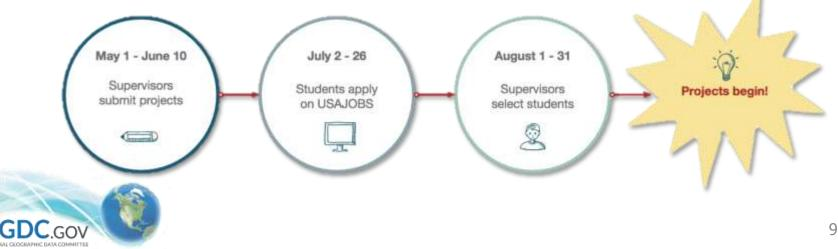
<u>Phase 1</u> – Initiate Federal Pilot 2017-2018

- Collaborate with Federal Partners
 - Establish Mentors
 - Identifying Education and Training
 - Identify Projects and Activities
 - Engaged the USGS Education Office to develop student opportunities
- **<u>Phase 2</u>** Expand Engagement in FGDC Community



Leverage State Departments – <u>Volunteer Student Foreign Service Initiative</u>

- About VSFS Initiated 2009
 - Volunteer eIntership for U.S. Citizens enrolled in a certificate or degree program
 - Sept-May Academic Year
 - Not Employees-Non-paid
 - Students Work up to 10hours a week





VIRTUAL STUDENT FOREIGN SERVICE

GeoPathways- 2017-2018 Project Sponsors/Mentors

	Organization	Project	Request
Jake Weltzin	USGS/Ecosystems	NPN R&D/Use Cases	1
Stinger/Derick	CSS	BISON R&D/Use Cases	2
Glenn Gumpel	CSS/NGP	GeoPackage R&D/Use Cases	1
Rob Dollison	CSS/NGP	National Map R&D/Use Cases	1
Jeremy Fee	Hazards	Disaster Resilience	2
Lorna Schmidt	CSS/FGDC-NGP	Arctic SDI	2
Jim Kreft	Water	Water R&D/Use Cases	1
Gary Latzke	Water	Water R&D/Use Cases	1
Angelica Gutierrez	NOAA	AmeriGEOSS/GEOGLOWS	6
Rich Frazier	CSS/FGDC	R&D/Use Cases/Communications	4
Roger Sayer	CLU	Ecosystems R&D/Use Cases	1

**Working with Bruce Quirk on UAV * **Engaging DHS/FEMA Public Health & Safety r

FGD

** Working on request from others

GeoPathways 2017-2018 VSFS Result

- Advertised 3 positions requested 8 students
- 24 Applicants Applied
- Selected 15 students so far
- 12 Universities from West, Central and Eastern U.S.
 - California State University
 - Del Mar College
 - San Jose State University
 - NC State University
 - Coastal Carolina University
 - UCLA

- Penn State University
- University of Maryland
- James Madison University
- University of Colorado
- University of Georgia
- Yale
- Diverse group of Men and Women representing various demographics



Deliverables – Sample List

- Case Studies
- Story Maps
- Fact Sheets
- Posters
- Social Media Content
- Videos
- Infographic Sheets
- Test Results
- GIS Applications and Tools

Planned Activities



Summary



GeoPathways 2017-2018

- Workforce Development
 Initiative
- Pilot program this year
- Leveraging VSFS
- Collaborating with CSS/USGS
 and Other Federal Agencies

*Opportunity to select from a pool of 40 additional students with geographic background through 9/18 – *Contact fgdc@fgdc.gov*